









# Survey-mode measurements and analysis

T. A. Herring<sup>1</sup> M. A. Floyd<sup>1</sup> M. Perry<sup>2</sup>

<sup>1</sup>Massachusetts Institute of Technology, Cambridge, MA, USA <sup>2</sup>University of Montana, Missoula, MT, USA

GPS Data Processing and Analysis with GAMIT/GLOBK and track
Hotel Soluxe, Bishkek, Kyrgyzstan
2-7 July 2018

http://geoweb.mit.edu/~floyd/courses/gg/201807\_Bishkek/

Material from R. W. King, T. A. Herring, M. A. Floyd (MIT) and S. C. McClusky (now at ANU)

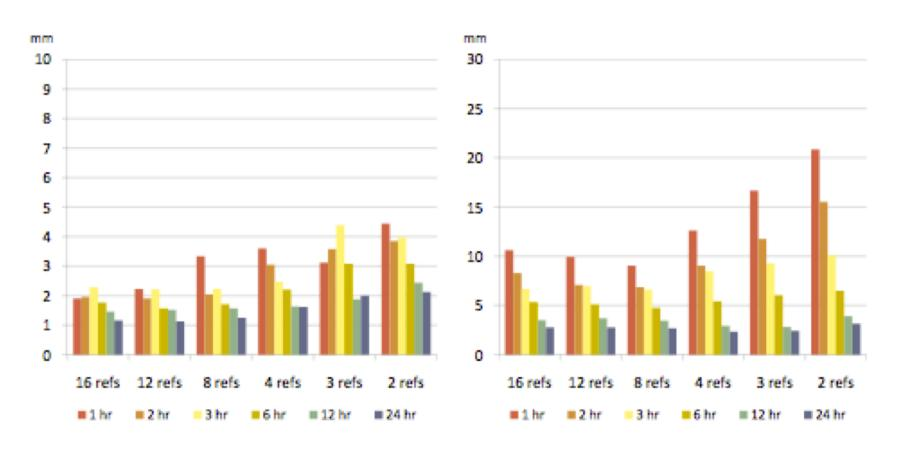
## Measurement strategies I Occupation time

- Given time and personnel constraints, what are the trade-offs between between spatial and temporal density?
- Ideally, you would like for the white noise position uncertainty for an occupation to contribute to the velocity uncertainty at a level less than the usually dominant long-period correlated noise
- Typical white noise uncertainties (horizontal and vertical) as a function of occupation time are:
  - 6–8 hrs: 2–2.5 mm (H), 5–10 mm (V)
  - 12-24 hrs: 1.0-1.5 mm (H), 3-5 mm (V)
  - 36–48-hrs: 0.7–1.0 mm (H), 2–4 mm (V)
- Observations over 3 or more days will give you more redundancy
- Observations of 5 or more days will be necessary for mm-level vertical uncertainties
- If your region has few continuous stations, you should consider running one or two survey-mode stations for the entire time of the survey to provide continuity

## Precision v session length for network processing

#### horizontal repeatability

#### vertical repeatability



## Measurement strategies II Monuments and instrumentation

- Issues in site and antenna selection:
  - Monument identification
  - Monument stability
  - Accessibility
  - Ease of setup
  - Multipath
  - Log (metadata) errors
  - Vandalism
- There is no clear prescription for all cases

Let's look at some examples...

## Three primary mounting options



Spike mount



Site VELA in the Soloman Islands.



Tech 2000 kit.





Tripod with optical or physical plummet

Courtesy UNAVCO web page

#### Surveyor's tripod

- Advantages:
  - Easily portable
  - Stable on flat ground
- Disadvantages:
  - Inconsistent height setup (variable multipath)
  - Easily disturbed



http://facility.unavco.org

## Fixed-height mast (e.g. Tech2000)

#### Advantages:

- Automatically centered
- Fixed height (reduces human error)
- Stable
- Identical multipath environment each setup

#### Disadvantages:

 Difficult first-time placement due to anchor installation (also requires large, hard surface)



http://facility.unavco.org

## Spike mounts

#### Advantages:

- Fixed height
- Low height reduces horizontal centering inaccuracy if slightly off level
- Easily hidden from vandals
- Disadvantages:
  - Awkward to level precisely and orientate antenna
  - Proximity to ground may increase direct multipath signal



http://facility.unavco.org

## Examples of survey marks



#### Site identification errors



#### Antenna setup errors

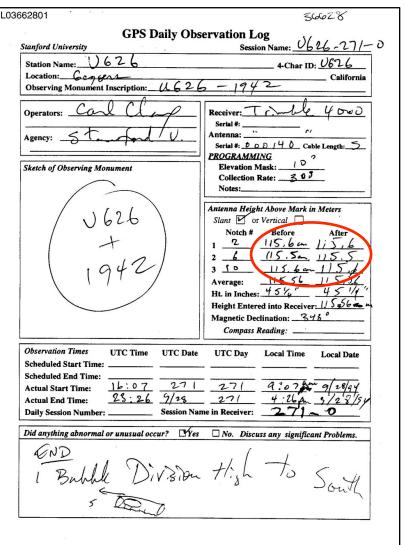
- Episodic survey setups can mean that measurements are not centered perfectly over a mark or the antenna height not measured accurately
- These measurements tend to exhibit an independent and random nature



#### Log (metadata) and archive errors

Critical: antenna type (serial #); height and type; monument id

2.10 OBSERVATION DATA G (GPS) teqc 2006Jul20 UNAVCO Archive Ops 20060725 16:48:2 Solaris 5.9 UltraSparc IIi cc -xarch=v9 SC5.5 =+- *Sparc BIT 2 OF LLI FLAGS DATA COLLECTED UNDER A/S CONDITION U626 U626 UNKNOWN Stanford University	
3414A05687 TRIMBLE 4000SSE NP 5.71 / SP 1.2	
3015A00136 TRM14532.00	ANT # / 1
-2683218 <del>.301</del> 4 -4185018.7102 3983204.9361	APPROX P
1.4755 0.0000 0.0000	ANTENNA:
1 1	WAVELENG
5 L1 L2 C1 P1 P2 30.0000	# / TYPE:
	INIDAVID
1994 9 28 16 7 30.0000000 GPS	TIME OF
	END OF H
94 9 28 16 7 30.0000000 0 5G 5G 6G17G20G24	
2437477.48856 1792564.39355 22428902.4774	22
-548226.77657 -402556.82256 20834866.1484	20
-567509.56556 -371824.37155 22860949.9614	22
1203057.74657 883752.12057 20612879.2734	20
793138.12755 501650.82355 22928979.6334	22

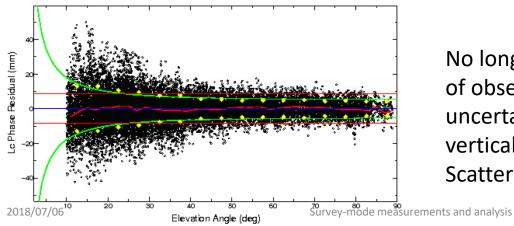


## Low mount in a good environment



STVP
Steven's Pass, Cascades
Range in western
Washington

18-cm spike mount



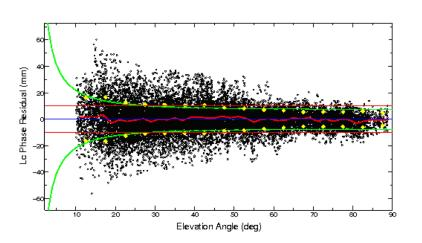
No long-term repeatability yet, but 44 hrs of observations in 2012 give formal uncertainties 0.5 mm horizontal, 3 mm vertical. Note minimal long-period signal Scattering.

#### Low mount in a dirty environment





Roadside meadow in western Washington 12.5-cm spike mount



Two 24-hr measurements in 2012 agree at 1 mm horizontal, 4 mm vertical though the formal uncertainties are 2 mm, 10mm due to high random noise (diffuse multipath or water vapor?) Note minimal long-period signal scattering. Long-term scatter is 3 mm horizontal, 5 mm vertical (monument instablity?)

#### High mount in a dirty environment



Flevation Angle (deg)

C033
Old survey mark in dirt in central Washington.
Tripod mount. (Train blockage was short-lived)

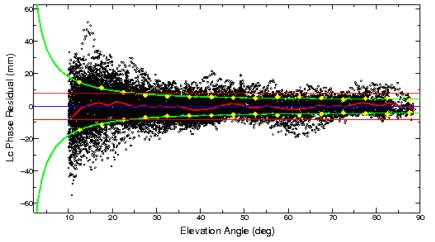
2012 19-hr session and 5-hr session agree at 1.5 mm horizontal, 3 mm vertical. Long-term repeatability 2 mm horizontal, 12 mm vertical.

Surprisingly little shortperiod multipath (dry dirt?)

### Low mount on a slope



LYFR
Rocky river bank
in eastern
Oregon
12.5-cm spike
mount



Single 14-hr session . Longperiod multipath due to slope and/or reflective rocks ?

#### Special characteristics of survey-mode data

- Editing is critical: every point counts
- Usually combined with cGNSS data to provide continuity and a tie to the ITRF
- Appropriate relative weighting needed in combining with cGNSS data
- Antenna meta-data may be more complicated
- Heights may be problematic if different antennas used
- Seasonal errors behave differently than in cGNSS data: best strategy is to observe at the same time of the year (unlike cGNSS, which has minimal seasonal sensitivity at 1.5, 2.5, 3.5 ....years total span)

#### Analysis strategy

- Generate time series and aggregated h-files for each survey
  - Use spans less than ~ 20 days to avoid biasing the position estimate from an in correct a priori velocity
  - Include cGNSS data only on days when sGNSS data are available to maintain common-mode cancellation
  - Aggregration of sGNSS positions estimate within each survey to allow better assessment of the long-term statistics
  - Edit carefully the daily values within each span
- Generate time series and a velocity using the aggregated h-files from a span of 3 or more years
  - Edit carefully the long-term time series
  - Add 0.5 of white noise ("sig\_neu") to the cGNSS estimates from each span to avoid overweighting the cGPS position estimates
  - Use a separate (e.g. PBO) analysis of the daily cGNSS time series to get the appropriate RW ("mar\_neu") values for each cGNSS site, then use the median RW for the sGNSS sites
- See sGPS\_recipe.txt for detailed commands

#### Editing example

