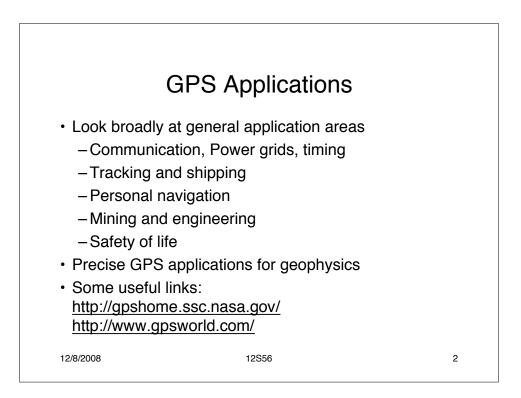
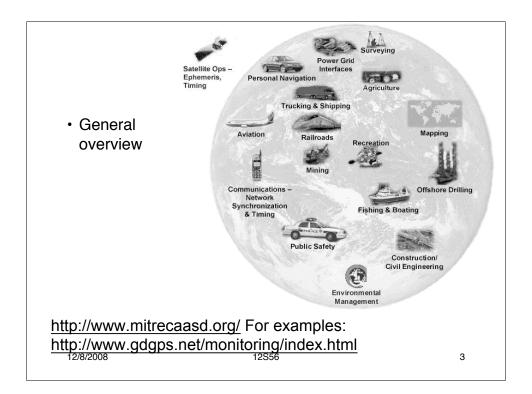
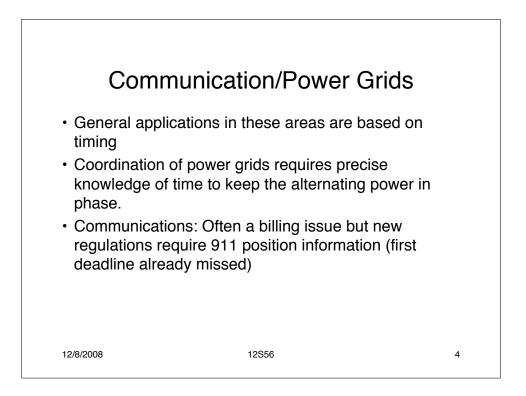
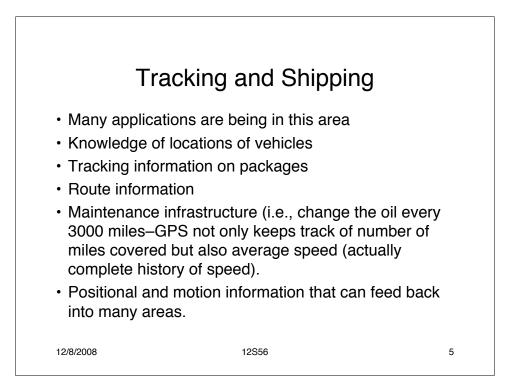
12S56: GPS Applications

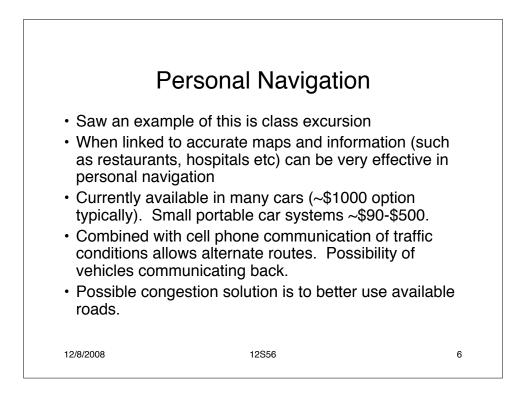
Thomas Herring (<u>tah@mit.edu</u>), <u>http://geoweb.mit.edu/~tah/12S56</u>

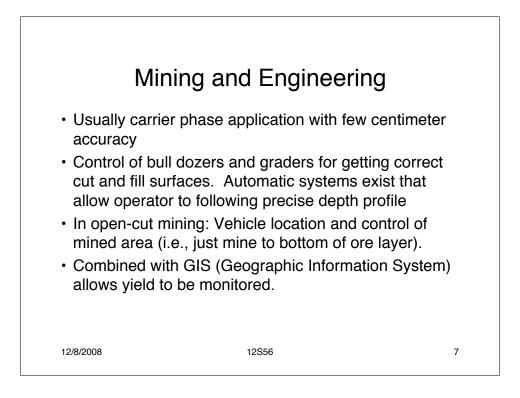


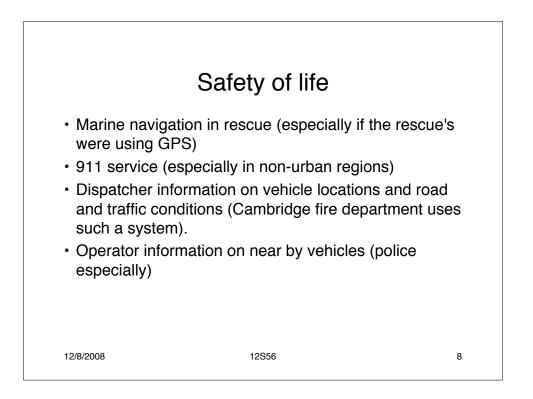












	Aviation	
	mentation system (WAAS): JS. Not approved yet for av ailable	
	king network in US provide i ctions to be transmitted from satellite.	•
 On-runway/tax at airports current 	iway tracking of aircraft: Ma ently.	jor problem
	gmentation system (LAAS) t will allow landing in inclem	
12/8/2008	12S56	9

Farming	
 Major application area. Harvest yield by position Precise fertilizer application Boundary issue (farm all of land and not be stopped by fences). 	
12/8/2008 12S56	10

